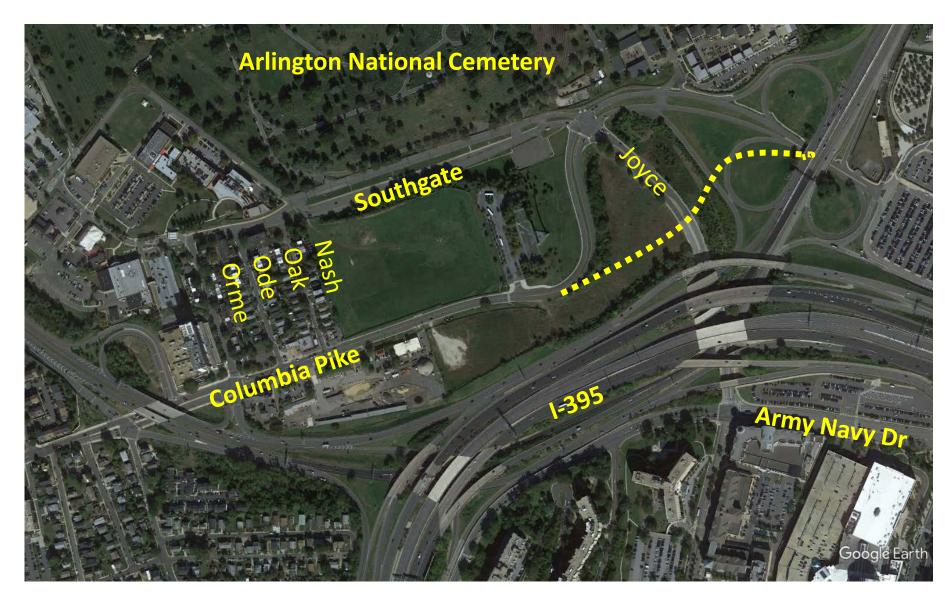
9 Feb clarification: new intersection of Columbia Pike and Washington Blvd on/off ramps will be signalized. Please see slide 4.
Arlington National Cemetery
Southern Expansion and Road

Realignment

Dana Bres Livability 22202 Working Group 8 February 2023 Aurora Highlands Civic Association

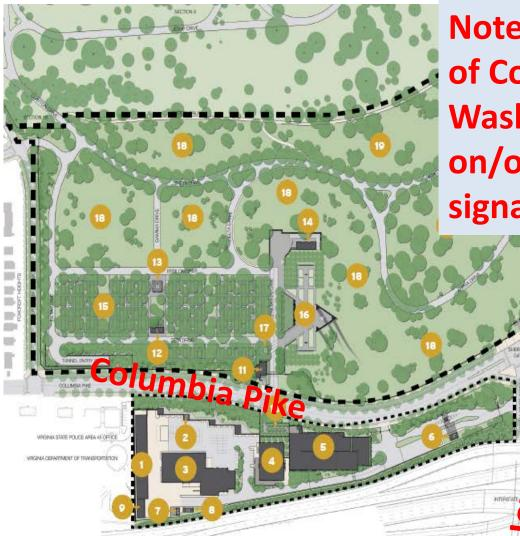
Location Orientation



Cemetery Expansion

- Expanding into the Navy Annex land
- Expanding Cemetery space and building Cemetery Maintenance Facility
- Requires roadway changes
 - Rerouting Columbia Pike
 - Constructing Nash Street
 - Shortening Joyce between Columbia Pike and A-N Drive
 - New intersection at Columbia Pike and Washington
 - Removing Southgate Road

Roadway Modifications

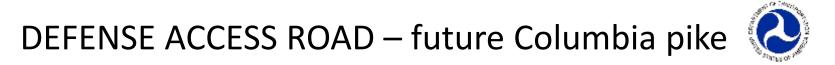


Note: new intersection of Columbia Pike and Washington Blvd on/off ramps will be signalized

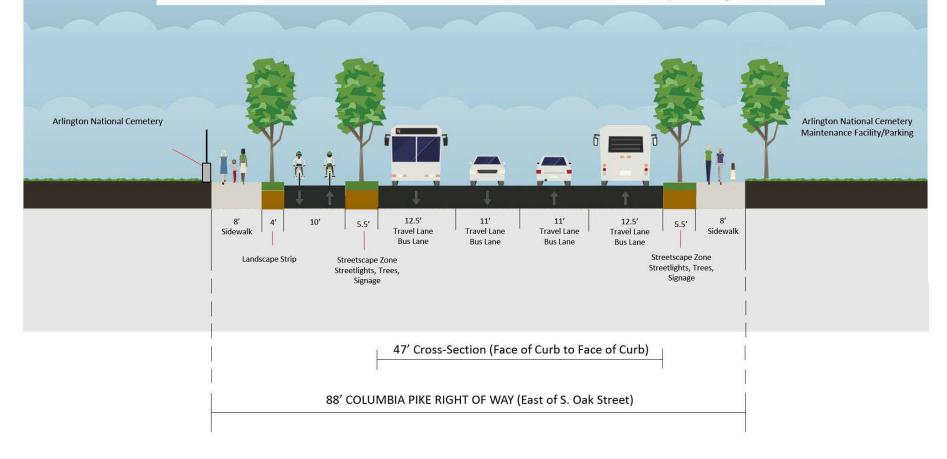
| е, | 14 | |
|----|-----|----------------------------------|
| 1 | L | Storage |
| 4 | 2 | Maintenance |
| J | 3. | Warehouse |
| | 4 | Office |
| 2 | 5. | Parking Garage |
| | 6. | South Joyce Access Control Point |
| 1 | 7. | Pesticide |
| | 8. | Hazmat |
| | 9. | Trash Enclosure |
| 1 | 10. | Parking Garage Plaza |

RUILIRE

- 11. Columbia Pike Pedestrian Access Poin
- 12. Restroom/Storage Building
- 13. Committal Shelter
- 14. Air Force Memorial Service Building
- 15. Columbaria 16. Air Force Memorial
- 17. Arrival Zone/Pioneer Wall
- 18. In-Ground Cremated Remains
- 19. Preset Crypts
- 20. Traditional Casketed



COLUMBIA PIKE IN THE VICINITY OF AIR FORCE MEMORIAL (Looking East)



Project Status

- Project communication is spotty, at best
- Multiple players ANC, Corps of Engineers, Federal Highway Admin
- Caution is in order, particularly at night
- Columbia Pike is currently closed Nash to Joyce
- Detour is Joyce Southgate Nash Col Pike
- Detour is poorly marked and unlit
- Detour from Col Pike to Nash badly marked
- Southgate to Joyce is confusing
- Particularly confusing for pedestrians and bicyclists

Schedule of Work Outside ANC

Phase 2-3 – Fall 2022-Fall 2024

- Close Columbia Pike Early 2023
- Tunnel and Retaining Walls Spring 2023
- Construct Columbia Pike from Nash to Joyce

Phase 4-5 – Fall 2024-Summer 2025

- Close Nash & Southgate Fall 2024
- Reconfigure Nash & Southgate
- Reopen Nash Street June 2025

Site Photos

- Site photos follow not shown in the presentation to AHCA
- Presentation will be posted to the Aurora Highlands Civic Association site

Joyce Looking North



 Only one traffic lane in the detour – not particularly obvious to motorists

Ped/Bike Detour on Sidewalk



- Northeast corner of Joyce and Army-Navy
- Pedestrian and bike path only on east side of Joyce

Lower Ped Detour is Good



• Wide sidepath along Joyce

Approaching Columbia Pike



- Roadway for detour is narrow
- Note crossing of pedestrian
 sidepath for
 construction
 parking

Sidepath Along Southgate



Sidepath along
 ANC fenceline
 heading uphill

Sidepath Along Southgate



- Shifts to south to follow traffic lanes
- Route is not particularly clear

North Entrance to AF Memorial



- Temporary access to AF Memorial off Southgate
- Sidewalk on south side ends here
- Poor lighting so crosswalk might be hazardous at night
- Bus stops on Southgate

Construction Materials in Detour



- Asphalt piles in pedestrian and bicycle detour
- Absence of warnings presents hazards to pedestrians and cyclists

Southgate Ped/Bike Detour



 Poorly marked ramp from roadway to sidewalk

Columbia Pike Approaching Detour



- Signs seem to suggest turning on Oak rather than Nash
- Motorists are often confused, stopping on Columbia Pike to decide where to turn

Confusion About the Detour



- Note the surprise sidewalk closure at midblock
 - No crosswalk to get to the pedestrian detour on other side of Columbia Pike
- No signage for pedestrians on detour

Columbia Pike at Night



- Sidewalk closed just ahead in this photo
- Pedestrians will have to cross mid-block without crosswalk
- Traffic turning onto Col Pike from Nash won't see the peds

Pedestrians Must Cross Col Pike



- Sidewalk on north side of Columbia Pike is closed east of Oak
- Pedestrians must cross Columbia
 Pike but no crosswalk is marked
- Sidewalk is on east side of Nash

Sidewalk along Nash




- Sidewalk on Nash is on east side of the roadway
- Note construction driveway to the right
- No street lights
- Sidewalk on Southgate is on south side of Southgate

Nash at Night



- No lighting and roadway glare
- Sidewalk on right (east) side

Eastbound on Southgate



- Sidewalk ends at the entrance to the AF Memorial
- Sidewalk ends and pedestrians must cross Southgate

Southgate at Night




- Sidewalk on right side
- Note street lights on closed section of Southgate
- No lighting on open part of the roadway

Joyce, Southgate and Col Pike



- Poorly marked
 "median" for
 traffic lanes on
 Joyce
- Lane is unclear for motorists, particularly at night
- Pedestrians must cross to the left

Joyce, Southgate and Col Pike at Night



- Barrels on opposite side of Columbia Pike creates a median
- Actual route is unclear
- More barrels would help